

NEWPORT NEWS SHIPBUILDING

VISITORS GUIDE

Chesterfield
Charles
Chesterfield
Charles
Charles
Charles
Charles
Chesterfield
Charles

INWIDDIE George SURRY Hampton



Table of Contents

| About NNS | 2 |
|--|---|
| Directions to Newport News Shipbuilding General Offices Building 520 | 3 |
| Directions/Map to the Bateman Center | |
| Hotels | 5 |
| Restaurants | 6 |
| Yard Map | 7 |
| High Level Map | 8 |
| Newport News Airport Map | 9 |
| Norfolk Airport Map | |
| | |



About Newport News Shipbuilding

For 125 years, the ships built at Newport News Shipbuilding, like the American shipbuilders who built them, have served our nation in peace and war, in times of adversity and in times of abundance. Our legacy of "Always Good Ships" includes the design, construction, overhaul and repair of more than 800 ships for the U.S. Navy and commercial customers.

Today, Newport News Shipbuilding, a division of Huntington Ingalls Industries, is the birthplace of the U.S. Navy's nuclear fleet. We are the nation's sole designer, builder and refueler of nuclear-powered aircraft carriers and one of only two companies capable of designing and building nuclear-powered submarines. We also provide fleet services for naval ships and have recently expanded our nuclear and manufacturing expertise into Department of Energy and alternative energy business ventures.

Headquartered in Newport News, Virginia, the shipyard's vast facilities span more than 550 acres along two miles of waterfront on the historic James River. We are the largest industrial employer in Virginia, employing nearly 19,000 people, many of whom are third and fourth generation shipbuilders. For more information, please visit www.huntingtoningalls.com/nns.

FACTS:

- Builder of the most complex ships in the world for the past 125 years
- Sole builder of U.S. Navy aircraft carriers, the world's largest warships
- One of two builders constructing nuclear-powered submarines
- Exclusive provider of refueling services for nuclear-powered aircraft carriers
- At the forefront of new ship technologies, specialized manufacturing capabilities and nuclear facility management
- Home of the Western Hemisphere's largest dry dock and crane
- Largest industrial employer in Virginia, employing nearly 19,000 people
- Largest non-governmental provider of fleet maintenance services to the Navy
- Successful management of the DOE's Savannah River Site with industry partners expanding into alternative energy markets

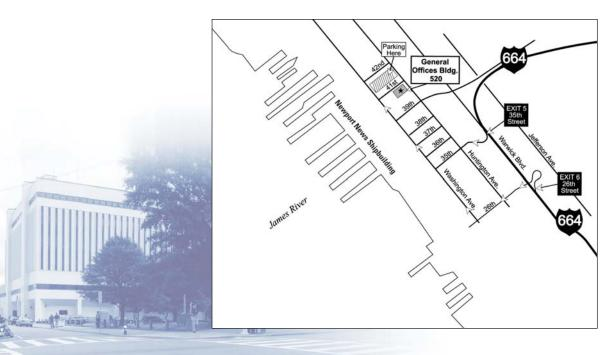


Directions to Newport News Shipbuilding General Offices-Building 520

Take Interstate I-64 East (from Richmond and Williamsburg) or I-64 West (from Norfolk)

- Take I-64 East or West to I-664 South (exit 264 Downtown Newport News/ Suffolk). Note: heavy construction near exit ramp (east bound ramp)

 approach with caution to avoid passing this exit.
- Travel approximately 4 miles; take 35th Street exit 5; keep RIGHT at the fork in the ramp; stay straight to proceed to Washington Avenue.
- Turn RIGHT onto Washington Avenue.
- Turn RIGHT onto 41st Street (one way); parking is on the LEFT (see map below).
- Building 520 will be on the RIGHT

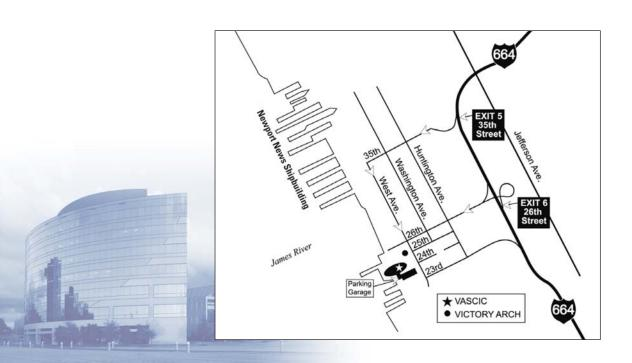




Directions to the Herbert H. Bateman Center (VASCIC)

Take Interstate I-64 East (from Richmond and Williamsburg) or I-64 West (from Norfolk)

- Take I-64 East or West to I-664 South (exit 264 Downtown Newport News/ Suffolk).
- Travel approximately 4.5 miles; take 26th Street (Exit 6); keep RIGHT at the fork in the ramp; stay straight to go onto 26th Street.
- Proceed through the next two lights to West Avenue.
- Turn LEFT onto West Avenue.
- VASCIC building will be on the RIGHT just beyond the Victory Arch (see map below).





Newport News, Hampton & Williamsburg Hotels

Embassy Suites

1700 Coliseum Drive, Hampton, Virginia, 23666

Williamsburg Inn

136 East Francis Street, Williamsburg, VA 23185

Hilton Garden Inn

180 Regal Way, Newport News, VA 23602

Williamsburg Lodge

310 S England St Williamsburg, VA 23185-4266

Courtyard Marriott

1917 Coliseum Drive Hampton, VA 23666

Marriott City Center

740 Town Center Drive, Newport News, VA 23606

Omni Hotel

1000 Omni Boulevard, Newport News, VA 23606

Kingsmill Resort & Cnfrnc Ctr.

1010 Kingsmill Rd Williamsburg, VA 23185

Holiday Inn Hotel & Suites

943 J. Clyde Morris Boulevard Newport News, VA 23601

Norfolk Hotels

Courtyard by Marriott

520 Plume Street, Norfolk, VA 23510

Sheraton Waterside Hotel

777 Waterside Avenue, Norfolk, VA 23510

Doubletree Club

880 North Military Highway, Norfolk, VA 23502

Hilton-Norfolk Airport

1500 N Military Hwy Norfolk, VA 23502-1800





Newport News and Williamsburg Restaurants

Al Fresco

11710 Jefferson Avenue, Newport News, VA 23606

Schlesinger's

1106 William Styron Square South, Newport News, VA 23606

Bonefish Grill

340 Oyster Point Road # 106 Newport News, VA 23602

Carrabba's Grill

12363 Hornsby Lane, Newport News, VA 23602-6958

Vintage Tavern

1900 Governors Pointe Drive, Suffolk, VA 23436-1138

Riverfront Chophouse

8032 Harbour View Boulevard, Suffolk, VA 23435

River's Inn

8109 Yacht Haven Road, Gloucester Point, VA 23062

King's Arms Tavern

409 E. Duke of Gloucester Street, Williamsburg, VA 23185

Norfolk Restaurants

Todd Jurich's Bistro

150 West Main Street, Suite 100, Norfolk, VA 23510

Freemason Abbey Restaurant & Tavern

209 West Freemason Street, Norfolk, VA 23510

Luna Maya

2000 Colonial Avenue, Norfolk, VA 23517

Kincaid's Fish, Chop & Steak House

300 Monticello Avenue #147, Norfolk, VA 23510





Yard Map

Building 902.....9

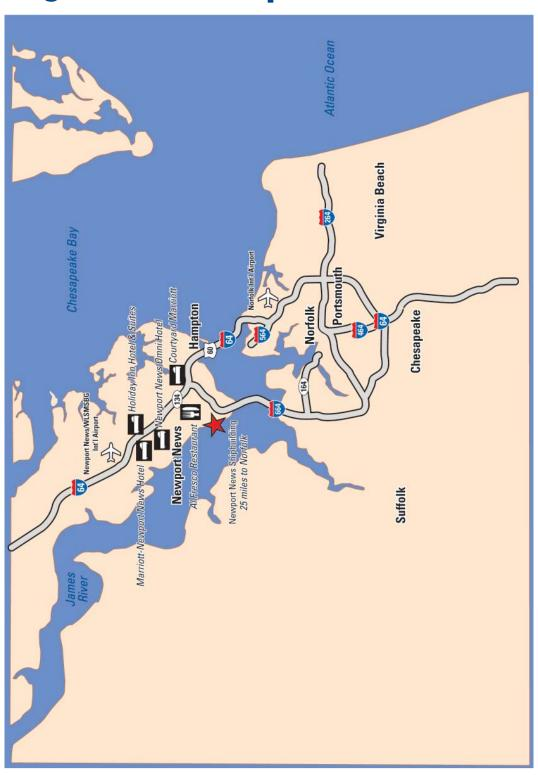
| Building 500 | Pier 3 | Building 903 | Building 901 |
|----------------|---------------|--------------|---------------------------------|
| Building 17441 | MOF Building2 | Building 863 | Building 520 (General Offices)4 |

Overview of Visitor Locations



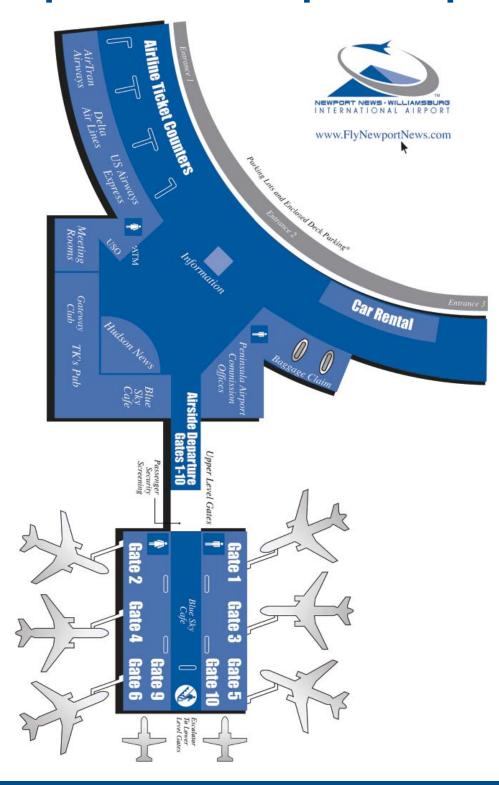


High Level Map





Newport News Airport Map





Norfolk Airport Map

